

Retail Land For Sale Strawberry Plains





Property Details

Name	Retail Land For Sale ~ Strawberry Plains
Address	1031 Shumard Avenue Knoxville, TN 37914
Lot 1 Lot 2	0.74 +/Acres 1.9 +/- Acres (2.64 +/- Collectively)
Sale Price	\$879,000 —> Reduced to \$799,000

Demographic Snapshot

	1 Mile	3 Mile	5 Mile
Population	785	8,707	25,247
Average Household Income	\$65,695	\$65,062	\$64,903

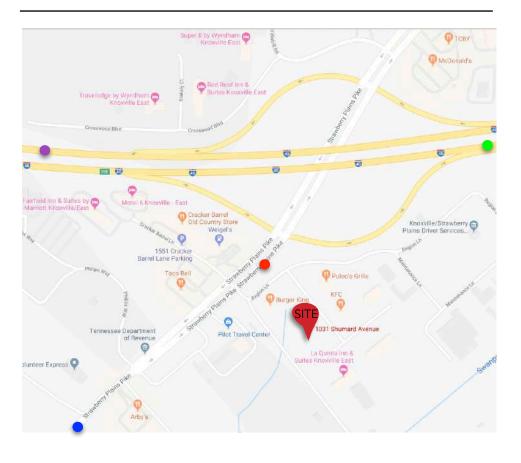
Market Overview

- Property located on Shumard Avenue off Strawberry Plains
 Pike between Burger King and La Quinta Inn & Suites
- Prominent location on busy exit 398 off of I-40; Strawberry
 Plains submarket of the Knoxville MSA
- Good access & visibility
- Located in the hub of 12 +/- Hotels/Inns bringing constant traffic and visitors to the area.

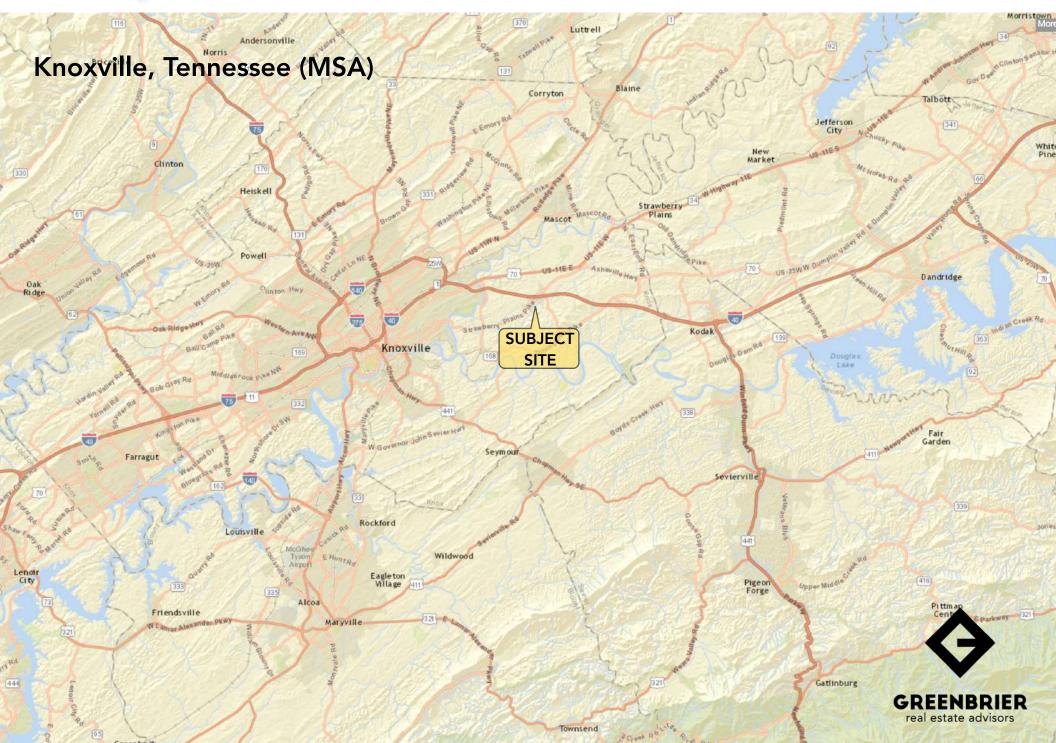
Traffic Counts

Strawberry Plains Pike	18,868 ADT •
Strawberry Plains Pike	10,662 ADT •
Interstate 40 (East)	71,000 ADT •
Interstate 40 (West)	75,158 ADT 🌘

Map







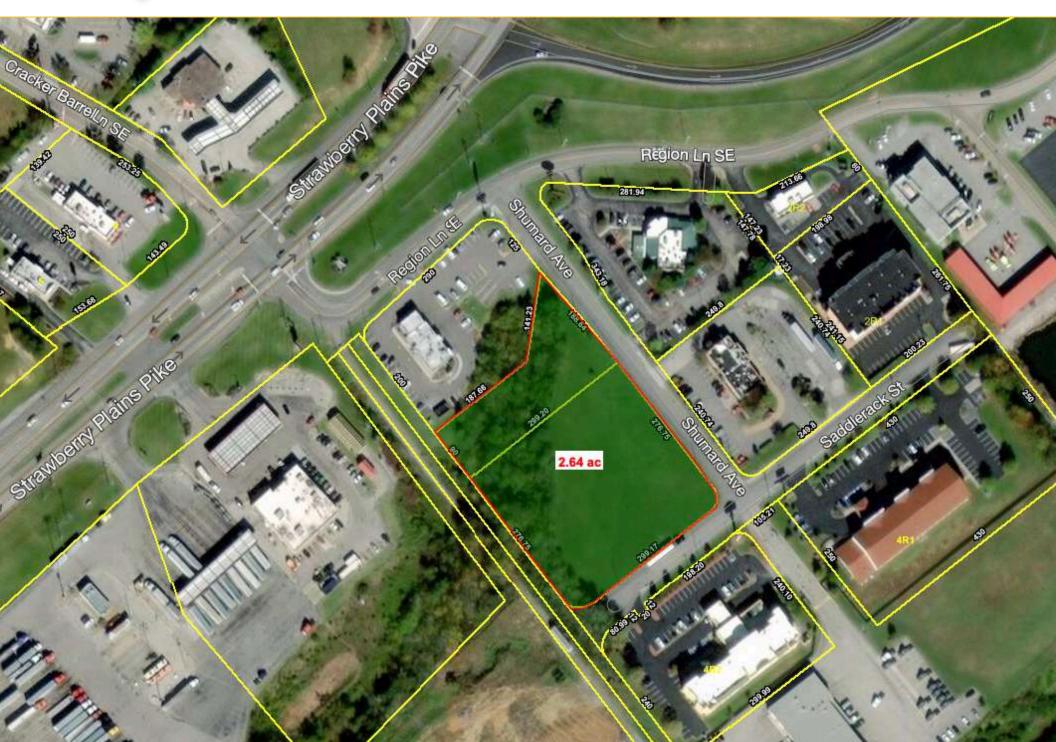






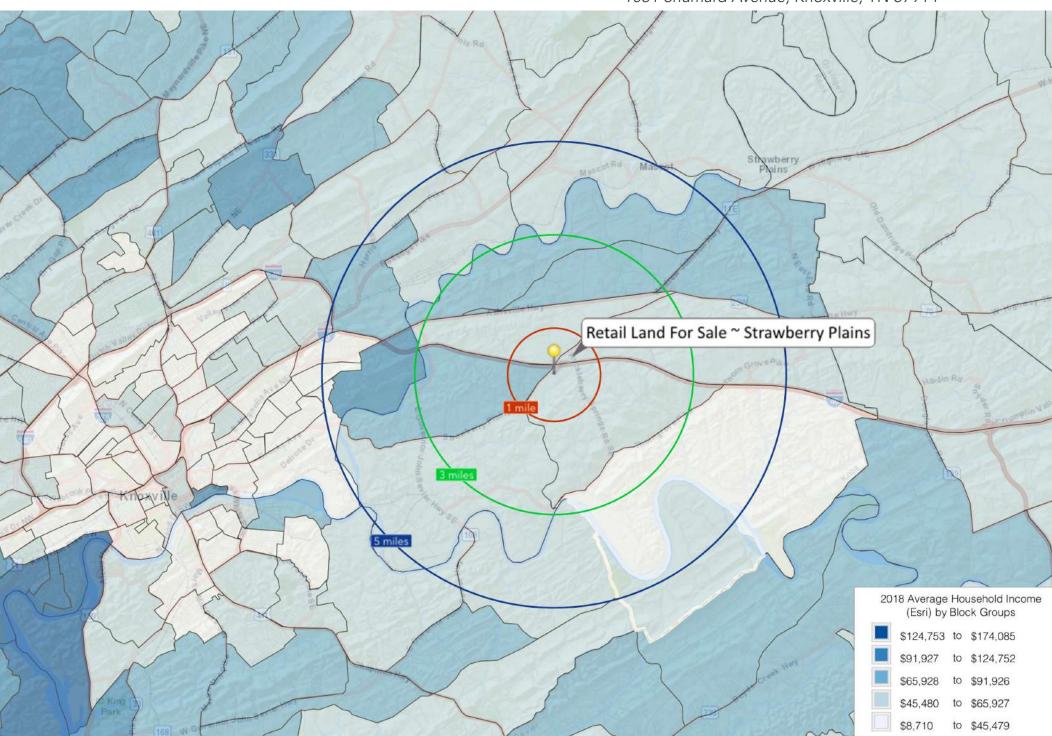






Income Map

1031 Shumard Avenue, Knoxville, TN 37914





Demographic Summary-

(5 Mile Radius)

KEY FACTS

25,247

Population



Average Household Size 43.8

Median Age

\$49,796

Median Household Income

EDUCATION

12%

No High School Diploma



33% High School Graduate



33% Some College

23%
Bachelor's/Grad/Prof
Degree

2017 Daytime Population

2017 Total Daytime 22,528
Population

2017 Daytime Population: 9,296 Workers

2017 Daytime Population: 13,232 Residents

BUSINESS



686

Total Businesses



8,352

Total Employees

Total Retail Sales



\$377,738,528

Total Retail Sales

EMPLOYMENT

White Collar



Blue Collar



Convicos

60%

26%

Unemployment Rate

3.9%

14%

1031 Shumard Ave, Knoxville, Tennessee, 37914



Average Household Income



\$64,903

2017 Average Household Income

ANNUAL HOUSEHOLD SPENDING



\$1,657

Apparel & Services



\$121

Computers & Hardware



\$2,726

Eating Out

\$4,101

Groceries

\$4,951

Health Care



432,226

MARKET ECONOMIC INFORMATION POPULATION FIGURES Knoxville, TN DMA 1,346,917 Ranked 62nd out of 210 DMA markets in U.S. KNOXVILLE, TN MSA 837,571 CITY OF KNOXVILLE POPULATION 178,874

KNOX COUNTY POPULATION

TOP EMPLOYERS	Employees
1. U.S. Department of Energy – Oak Ridge	12,927
2. Covenant Health	9,016
3. University of Tennessee	8,754
4. Mercy Health Partners	5,711
5. Wal-Mart Stores	4,869
6. K-VA-T Food Stores (Food City)	3,853
7. State of Tennessee	3,834
8. University Health Systems	3,727
9. Knox County Government	3,021
10. Denso Manufacturing	3,000
11. Clayton Homes	2,695
12. Dollywood	2,573
13. Blount Memorial Hospital	2,180
14. Blount County Schools	2,100
15. Yum Brands	2,000

MSA SECTOR BREAKDOWN ON EMPLOYMENT

Industry	Employees
Construction	17,200
Finance, Insurance, Real Estate	15,100
Government	55,200
Manufacturing – Total	47,700
– Durable Goods	32,000
– Nondurable Goods	15,700
Services	96,400
Trade	91,000
Transportation, Communications,	15,600
& Public Utilities	

UNIVERSITIES & COLLEGES	Enrollment
The University of Tennessee	26,877
Pellissippi State Community College	11,259
Roane State Comm. College (Harriman)	6,801
Tusculum College (Greeneville)	2,128
Carson Newman	1,713
Bryan College (Dayton)	1,466
Maryville College	1,213
Tennessee Wesleyan College	1,080
South College	1,010
Johnson University	845

AREA HOSPITALS	# of Beds
University of Tennessee Medical Center	581
Fort Sanders Regional Medical Center	517
St. Mary's Medical Center	473
Baptist Hospital of East Tennessee	329
Parkwest Medical Center	320
Lakeshore Mental Health Institute	250
East Tennessee Children's Hospital	240

