

Multi-Purpose/Office for Sale

1455 Cline Street Knoxville, TN 37921

CENTRAL COMMUNICATIONS ELECTRONICS

Contacts:

Josiah Glafenhein (865) 206-0180 josiah@greenbrier-rea.com ryan@greenbrier-rea.com

Ryan Matthews (865) 320-0646



Greenbrier Real Estate Advisors 1200 E Magnolia Avenue Knoxville, TN 37917 www.greenbrier-rea.com



Property Summary -

Property Details

Name	Multi-purpose/Office Building for Sale ~ North Knoxville
Address	1455 Cline Street Knoxville, TN 37921
Building Size	5,800 +/- SF
Lot Size	0.58 +/- Acres
Price	\$399,900.00
**Note	Building diagonally NW is also available for sale (<i>3,800 SF</i> +/-) ~ 1501 Cline Street **Please see agent for more details.

Demographic Snapshot

	1 Mile	3 Mile	5 Mile
Population	11,040	84,300	160,993
Average Household Income	\$43,785	\$42,049	\$52,847

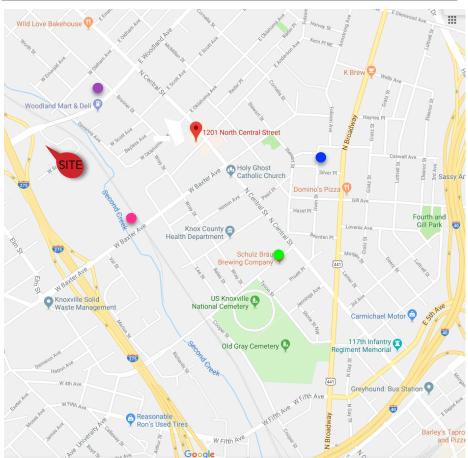
Market Overview

- Multi-purpose bldg. for Sale located on Cline Street just off I-275 At Woodland Ave.
- Space offers a wide range of use opportunities
- Centrally located near historic neighborhoods of Old North Knox and 4th & Gill and only 1.5 miles from Downtown Knoxville
- Growing entertainment and restaurant area
- Area retailers include: Three Rivers Market, Central Flats & Taps, K Brew, Schultz Brau Brewing Company, etc...
- Service parking lot with ample spaces

Traffic Counts

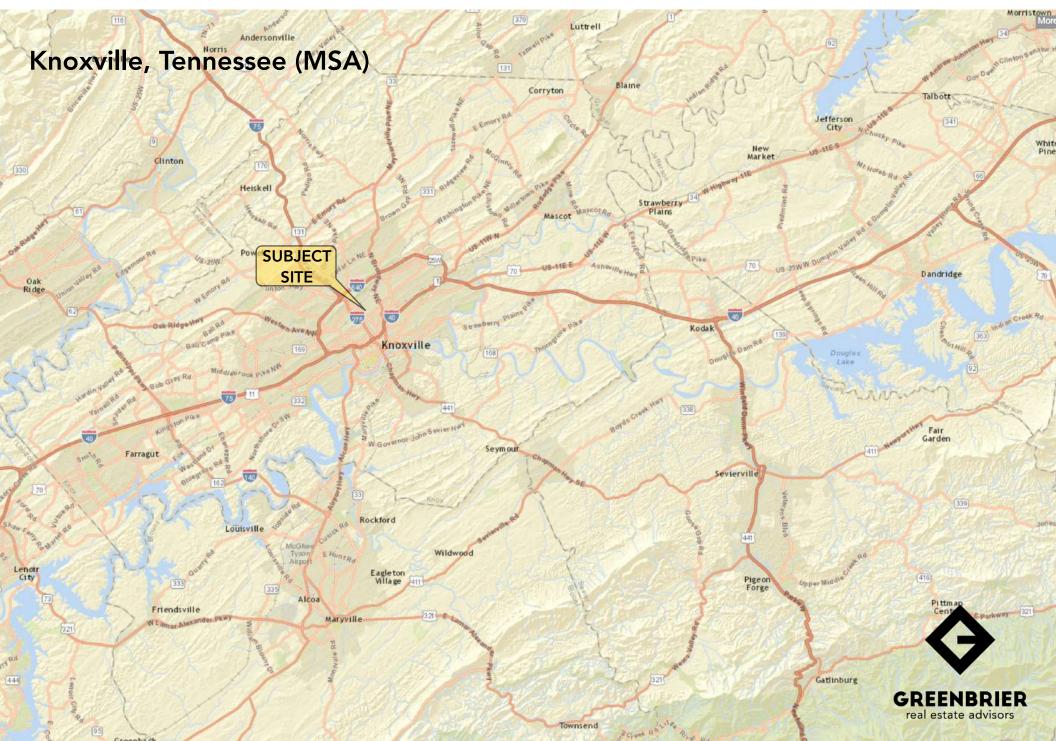
W Woodland Avenue	14,846 ADT .
W Baxter Avenue	8,510 ADT 📍
N Central Street	8,139 ADT 🛛 鱼
N Broadway Street	28,690 ADT 🔍

Мар



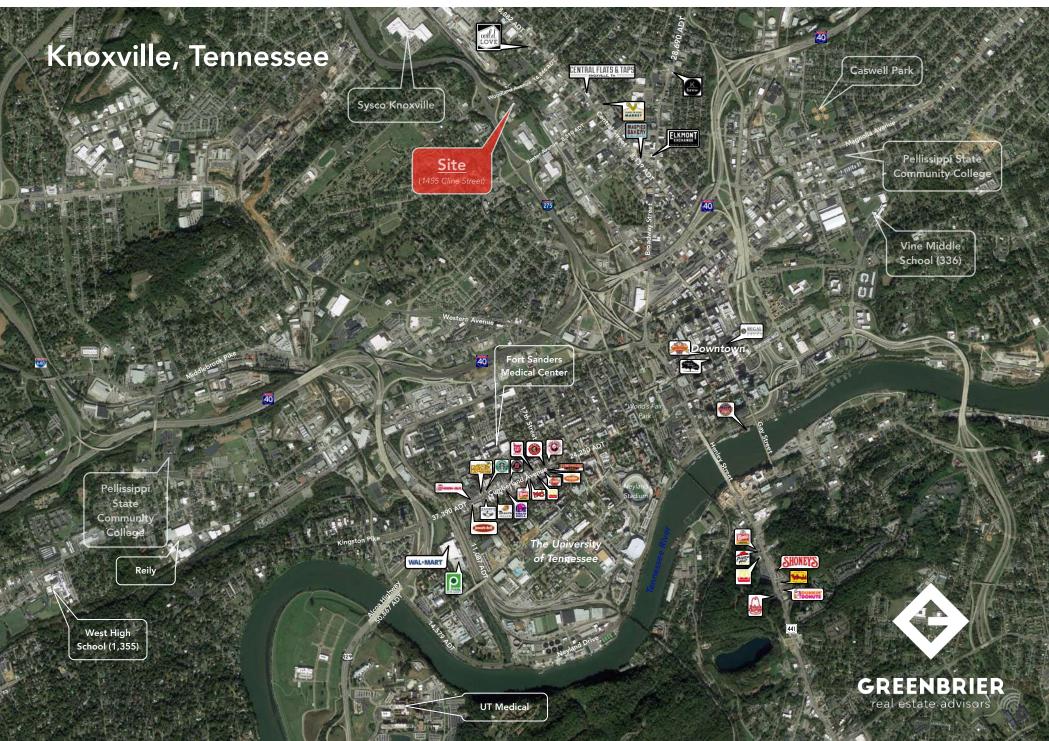


Regional Map



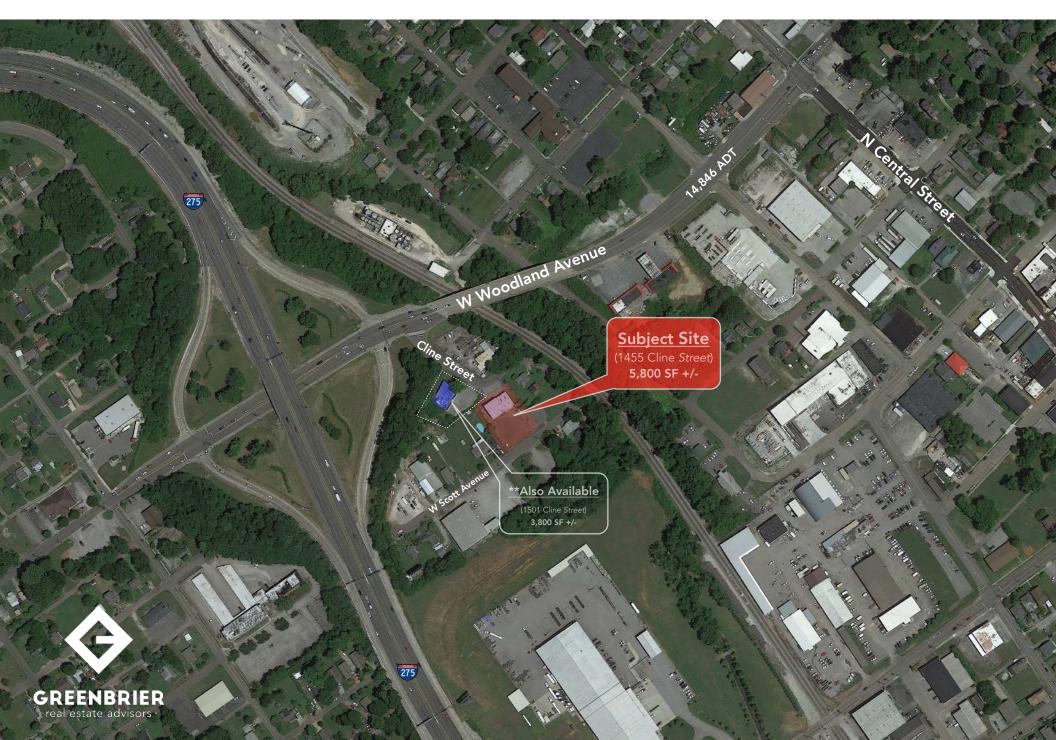


Market Aerial





Site Aerial-



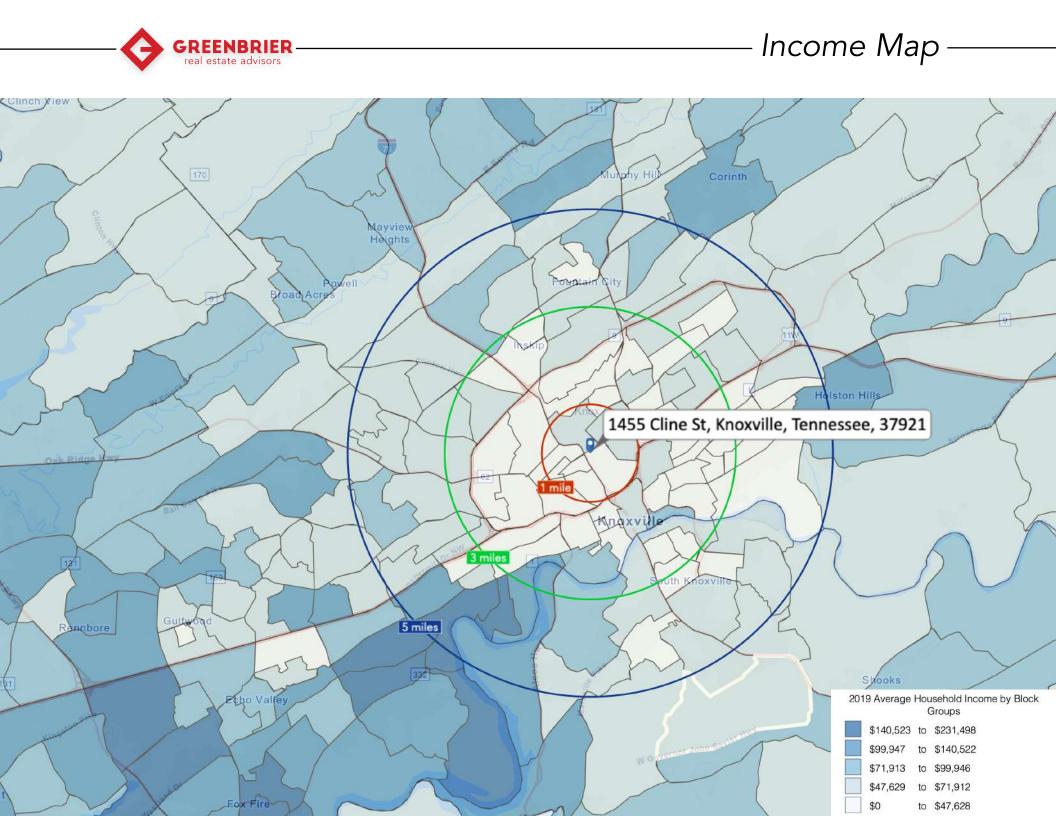


Street View-

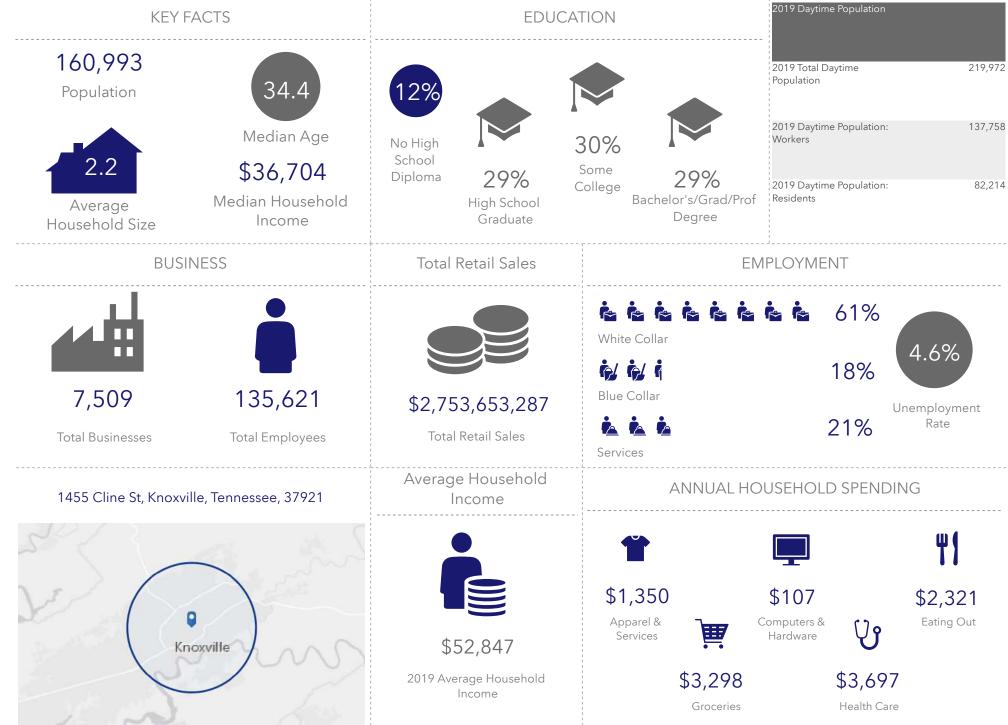
(1455 Cline Street)







Demographic Summary (5 Mile Radius) EDUCATION



GREENBRIER real estate advisors



Knoxville MSA Overview-

MARKET ECONOMIC INFORMATION

POPULATION FIGURES	
Knoxville, TN DMA Ranked 62nd out of 210 DMA markets in U.S.	1,346,91
KNOXVILLE, TN MSA	837,57
CITY OF KNOXVILLE POPULATION	178,87
KNOX COUNTY POPULATION	432,22

TOP EMPLOYERS	Employee
1. U.S. Department of Energy – Oak Ridge	12,92
2. Covenant Health	9,01
3. University of Tennessee	8,754
4. Mercy Health Partners	5,71
5. Wal–Mart Stores	4,869
6. K–VA–T Food Stores (Food City)	3,853
7. State of Tennessee	3,834
8. University Health Systems	3,72
9. Knox County Government	3,02
10. Denso Manufacturing	3,000
11. Clayton Homes	2,69
12. Dollywood	2,573
13. Blount Memorial Hospital	2,18
14. Blount County Schools	2,10
15. Yum Brands	2,00

MSA SECTOR BREAKDOWN ON EMPLOYMENT

Industry	Employees
Construction	17,200
Finance, Insurance, Real Estate	15,100
Government	55,200
Manufacturing – Total	47,700
– Durable Goods	32,000
– Nondurable Goods	15,700
Services	96,400
Trade	91,000
Transportation, Communications,	15,600
& Public Utilities	

UNIVERSITIES	&	COLLEGES	

The University of Tennessee	26,87
Pellissippi State Community College	11,25
Roane State Comm. College (Harriman)	6,80
Tusculum College (Greeneville)	2,12
Carson Newman	1,71
Bryan College (Dayton)	1,46
Maryville College	1,21
Tennessee Wesleyan College	1,08
South College	1,01
Johnson University	84

AREA HOSPITALS

University of Tennessee Medical Center Fort Sanders Regional Medical Center St. Mary's Medical Center Baptist Hospital of East Tennessee Parkwest Medical Center Lakeshore Mental Health Institute East Tennessee Children's Hospital

