

GREENBRIER North Cedar Bluff ~ Development Site real estate advisors

507 N. Cedar Bluff ~ Knoxville, TN 37923





Property Details

Name	Cedar Bluff Development Site
Address	507 N. Cedar Bluff Knoxville, TN 37923
Lot Size	1.09 +/- Acres
Lease Price	See Agent

Demographic Snapshot *2024 Data

	1 Mile	3 Mile	5 Mile
Population	7,570	62,395	151,043
Average Household Income	\$84,110	\$110,677	\$122,954

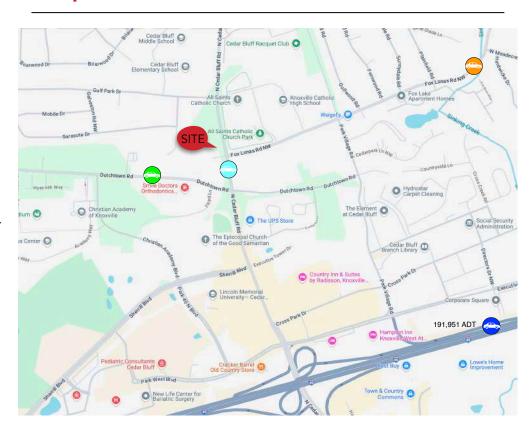
Market Overview

- Property located on N. Cedar Bluff Road in the Cedar Bluff submarket of West Knoxville, TN
- High activity retail area
- Great visibility and daily traffic counts
- Daytime population of 151,043 within 5 mile radius
- Strong multi-family presence in the vicinity
- Close proximity to I-40 Interchange with 191,951 ADT

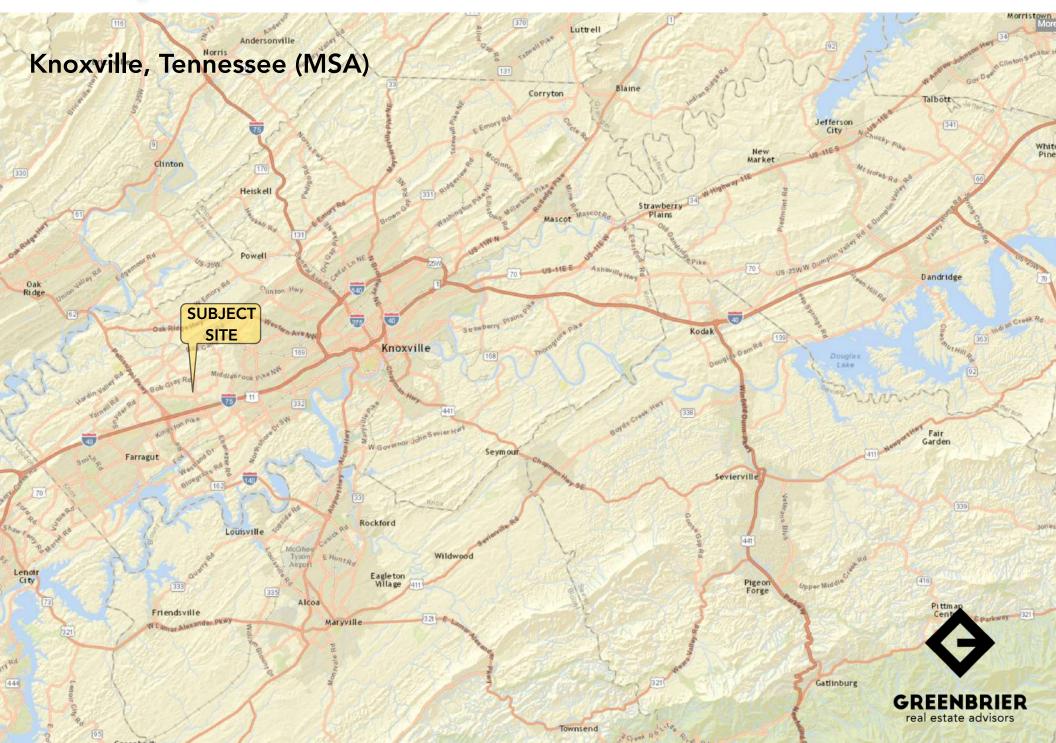
Traffic Counts *2023 Data

Cedar Bluff Road	20,108 ADT	•
Dutchtown Road	7,852 ADT	•
Fox Lonas Road	3,746 ADT	•
Interstate 40	191,951 ADT	•

Map

















507 N Cedar Bluff Road ~ Knoxville, TN 37923

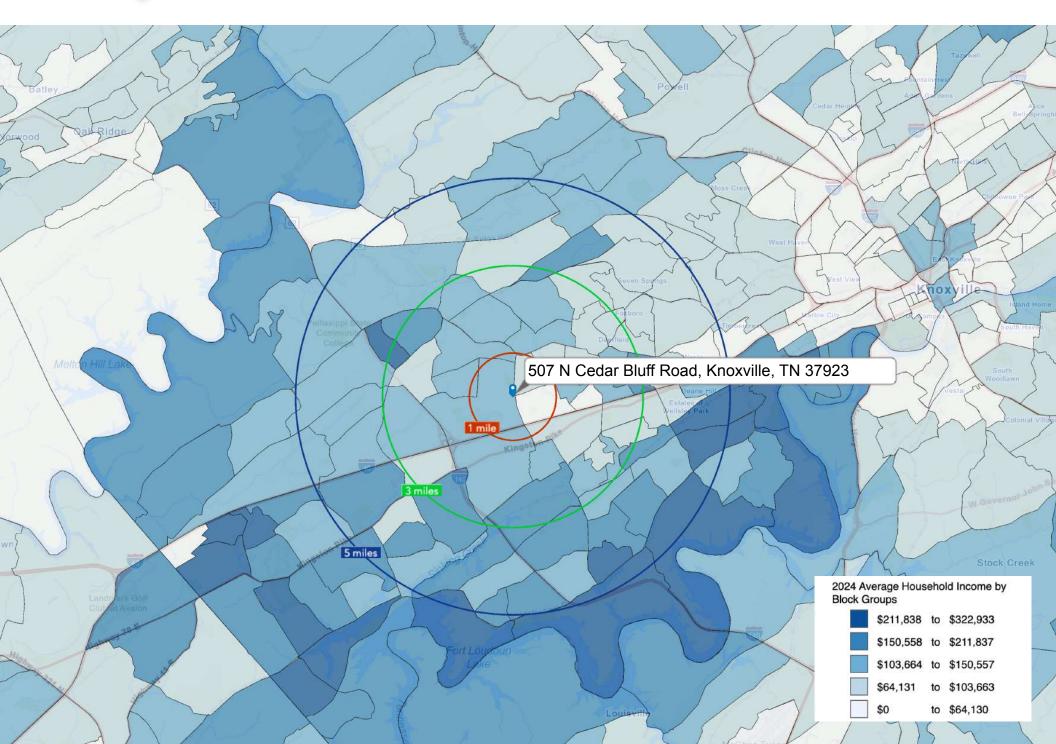




507 N Cedar Bluff Road ~ Knoxville, TN 37923









Demographic Summary-

(5 Mile Radius)

KEY FACTS

151,043



sri)



2.4
Average
Household Size

\$93,443 Median Household Income

EDUCATION

3%

No High School Diploma



17% High School Graduate



Some College

54% Bachelor's/Grad/Prof Degree 2024 Daytime
Population

2024 Total Daytime 170,015
Population

2024 Daytime 98,219
Population: Workers

2024 Daytime 71,796
Population: Residents

BUSINESS



6,969

Total Businesses



98,278

Total Employees

EMPLOYMENT

White Collar



Blue Collar



Services

77%

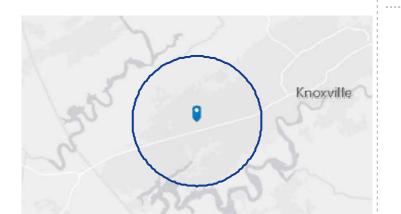
12%

2.9%

10%

Unemployment Rate

507 N Cedar Bluff Rd, Knoxville, Tennessee, 37923



Average Household Income



2024 Average Household Income

Total Retail Sales



\$16,822,843,779

2024 Total (SIC01-99) Sales (\$000)